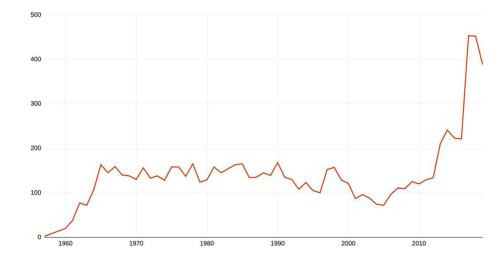
Putting insight in the hands of decision makers

Innovations for Urban Monitoring and Mapping

Understanding Risk West and Central Africa November 2019

More data

Our capacity to produce data is growing at a fast pace. Hundreds of satellites circle the Earth sending back petabytes of imagery and readings every day. Advances in AI allows us to analyze this at higher speed.



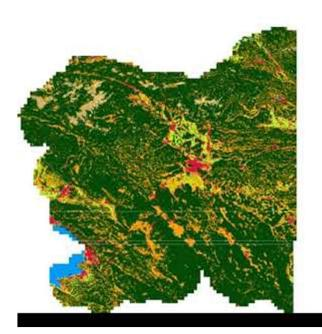
Objects launched into space

Source: Online Index of Objects Launched into Outer Space, UNOOSA

¥

fastai-serving

At Development Seed we support organizations to run ML on imagery, and do so at scale. We do this by building open technologies like Chip-n-Scale, fastai-serving.




LULC mapping in Slovenia Query Planet project with ESA Phi Lab and Sinergise



Label Maker

Label Maker makes it easier to generate label data and packages satellite imagery with data from OpenStreetMap.

More about Label Maker





Putting this data in the hand

We need to be building tools that put data in hands of decision makers in ways they can consume it:

- Open tools that allow people to see under the hood, and understand what is going on.
- Tools that **combine data streams** so they can draw insight from a richer set of inputs.





Show City Information

© Mapbox © OpenStreetMap Improve t

Madrid

Latest Change Detection and OSM Edits

How good is your map?

2018

Urchn tells you where map is incomplete and out of date. Satellite change detection flags features that have changed since they were mapped.

Urchn

+

Map Cities About

Veur

Ho Chi Minh City

0

02

Latest Change Detection and OSM Edits

How good is your map: Urchn scans recent satellite imagery to show you where there are more buildings on the ground than there are on your map. Select a Grid Data Source: OKM Dereky Sq. Km of OSM Buildings Main City Nhà Bè Mapo @ OpenStreetMap Improve

QUANG TRUNG

Urchn

+

de Madrid

Majadahonda

Latest Change Detection and OSM Edits

Map Cities About

Urban Dynamics

Móstoles

We show you where cities are growing and changing before the construction finishes.

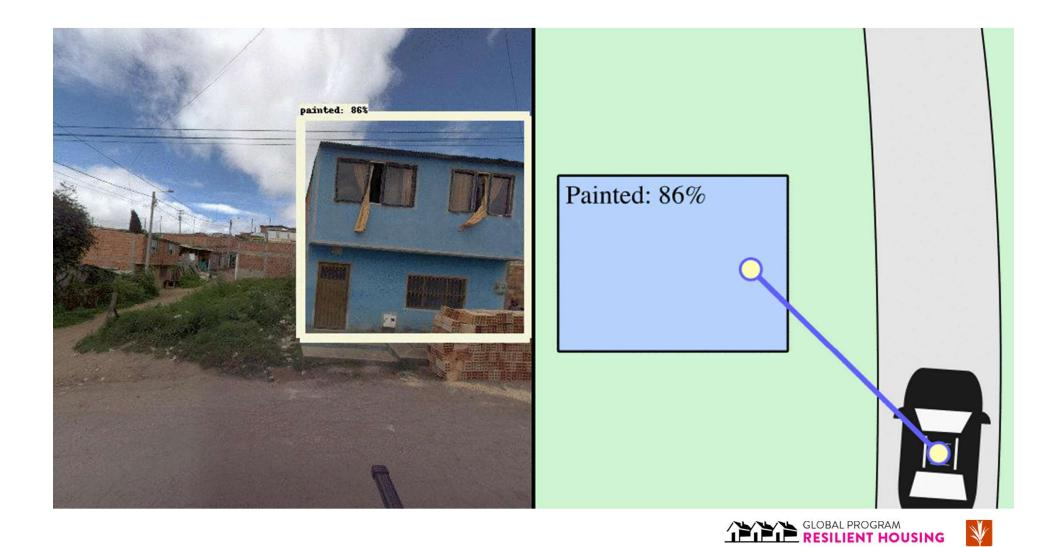
AUTOVIA DEL NOROESTE

Pozuelo de Alarcón BUS/VAO

Unedited Since Change OSM Edit

Housing Passports





Predictions & Footprints

文教会

Relating predicted characteristics to building footprints.

HOUSING PASSPORTS COLOMBIA

A A PASSPORT

φ×



Combining data streams

Housing Passports combines data from street level and overhead imagery and field collection to provide a more complete picture of vulnerability.



LOCATION

LATITUDE **4.549682** LONGITUDE **-74.161051**

EVALUATION

AREA	56.8767174981
AVG SLOPE	4.35222031222
AVG HEIGHT	9.50733462087
FLOORS	3
VOLUME	541

STREETVIEW DETECTION

CONSTRUCTION ML	complete
DESIGN ML	designed
MATERIAL ML	GLOBAL PROGRAM



A Mapillary image by sarahantos Jul 27, 2018

RISK

+

~

HP Mobile

Housing Passports mobile, a proof of concept that brings inference to the field.



V

More info

More about Housing Passports:

- <u>Building better before the next disaster</u>
- <u>Finding vulnerable housing in street view images</u>



Want to know more?

Emailolaf@developmentseed.orgWebsitehttp://developmentseed.org

